

WICKHAM MARKET NEIGHBOURHOOD PLAN

OPEN DAY 18 MARCH 2018



WELCOME

- This 18 minute brief will cover:
 - Background
 - Our Vision
 - External Reports
 - Proposed Options
 - Next Steps
- Please sign in if you have not already done so
- Please fill in Questionnaire
- Tea and Coffee available



BACKGROUND

- SCDC Local Plan 2010 2027
 - Wickham Market Housing Allocation already met
- SCDC Local Plan Review 2014 2036
 - 1,645 new dwellings not currently allocated
- WM Neighbourhood Plan 2011 2036
 - Between 32 and 110 additional dwellings needed
 - Land to be earmarked for business development
 - Local green spaces
 - New Car Park



NEIGHBOURHOOD PLAN BENEFITS

- Community Led
- To be the guide for all Planning Decisions in Wickham Market
- The Right Housing in the Right Place
- Community Infrastructure Levy (CIL) this is money given to the Parish Council for village improvements
 - When NP approved CIL rises from 15% to 25%
 - Wickham Market is a Medium Area £90 per m²
 - Average house is 76m² gives about £1700 per house



NEIGHBOURHOOD PLAN VISION


AIMS

- Housing for All
- An Inclusive and Caring Society
- A Viable Community
- Maintaining the

Green Environment

- An Attractive Village Centre
- Traffic and Parking
- Better Facilities and Services

(As per Draft Vision previously circulated. There was no need to amend draft after consultation – a few copies available)





EXTERNAL REPORTS

- Housing Needs Assessment AECOM
- Heritage and Character Assessment AECOM
- Landscape Appraisal Independent Consultant
- Site Assessment AECOM
- Habitats Regulations Assessment Screening Report – Navigus Planning
- Strategic Environmental Assessment Scoping Document – Navigus Planning



HOUSING NEEDS ASSESSMENT

Housing Needs Assessment – AECOM - July 2016 -Extracts

- Wickham Market had 101 new dwellings 2011 2016
- Between 32 and 110 additional dwellings needed by 2036
- 32 is an absolute minimum figure.
- The social rented sector in Wickham Market is double that of Suffolk Coastal
- Gives rise to heightened need for affordable housing
- Wickham Place's mix of two to five bed houses not designed for local need.
- Completions since 2011 have a predominance of 3-4 bed properties.
- Need for smaller homes for the recently retired and/or over-55s to downsize into properties which are specifically designed to facilitate independent living for longer. These could include smaller detached/semidetached/terraced homes with some bungalows.



HERITAGE & CHARACTER ASSESSMENT

AECOM February 2017

- Focused on the built environment
- Summary of the history and character of Wickham Market.
- Gives evidence and principles to support the development of policies
- Landscape character assessment is a process used to describe and articulate what is special and distinctive about a particular place
- The information generated through the process of characterisation can be used as evidence to support the planning and design process.
- Policies can then ensure that development responds to local character and history, and reflects the identity of local surroundings and materials, while not preventing or discouraging appropriate innovation.



- Written by Lucy Bachelor Wylam and Isolde Cutting – Independent Landscape Consultants
- Three Parts
 - Part 1 Landscape Character Assessment
 - Part 2 Key Views Assessment
 - Part 3 Landscape Sensitivity Assessment
- Focused on land surrounding Built Environment

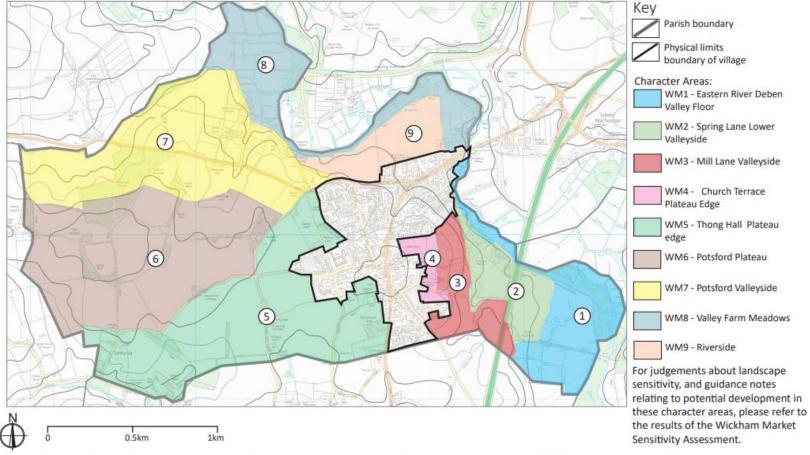


Copies available to view

Part one

Parish Character Area map

Figure LCA3: Parish Character Areas



WICKHAM MARKET NEIGHBOURHOOD PLAN : Evidence Base : Landscape Assessment : Part one: Landscape Character Assessment DRAFT D2



9

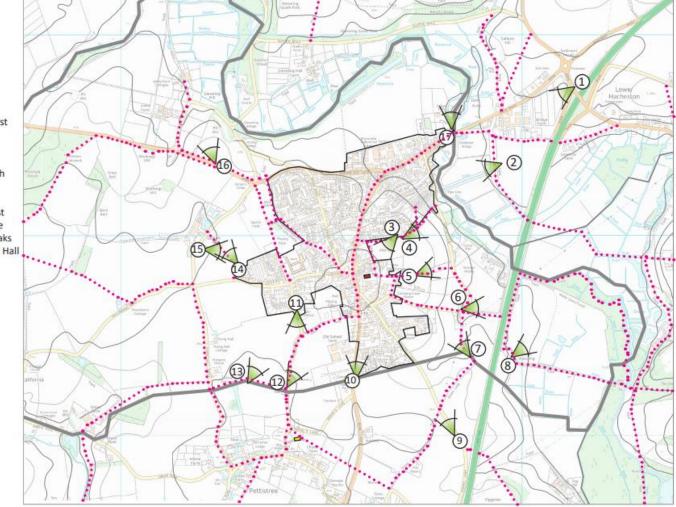
Copies available to view

KEY VIEWS MAP

- 1. Approach to A12 junction
- 2. Footpath off Ash Road
- 3. Allotments, towards church
- 4. Footpath east of allotments
- 5. Vicarage Footpath looking east
- 6. Bottom of Mill Lane
- 7. Footpath Green Lane
- 8. Fowls Watering meadows
- 9. Chapel Lane, towards the north
- 10. High Street towards centre
- 11. Walnuts Lane looking south
- 12. Walnuts Lane view to the east
- 13. Footpath west of Walnuts Lane
- 14. Footpath north-west of The Oaks
- 15. Thong Hall Road, near Gelham Hall
- 16. Footpath, near Valley Farm
- 17. Deben Mills

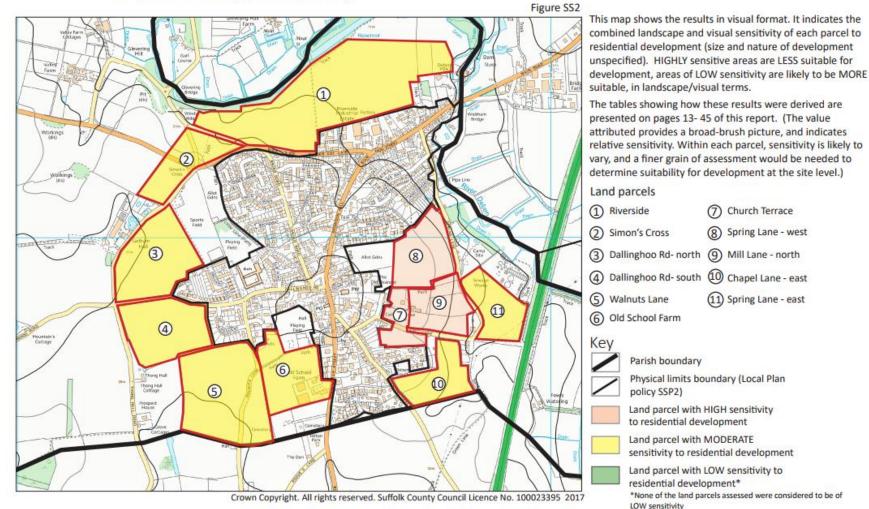


Definitive and permissive footpaths and Wickham Market Circular Walks



Copies available to view

5. RESULTS: Land parcel sensitivity



LOCAL SITE SELECTION CRITERIA

Housing

- Should be adjacent to the built-up area boundary and good links to the village facilities.
- Should not increase congestion at the choke points within the village which are: four sections of the High St being; the War Memorial to the Coop, the Hill to Chapel Lane, Revetts to the George and Border Cot Lane to Spring Lane and also Dallinghoo Rd leading off the Hill.
- The site should have two-way access to either the B1438 or B1078.
- Road traffic from any development should not increase traffic past the School on Dallinghoo Road.
- Any development must be capable of providing safe pedestrian routes to the school, medical centre, community facilities, e.t.c.
- Ecological impact/s, impacts on hedgerows, trees, meadows, river valley land must be kept to a minimum.



SITE ASSESSMENT REPORT

AECOM Report - Mar 18

Tasked to assess 27 sites in line with the extant guidelines to ascertain which sites may be suitable for development.

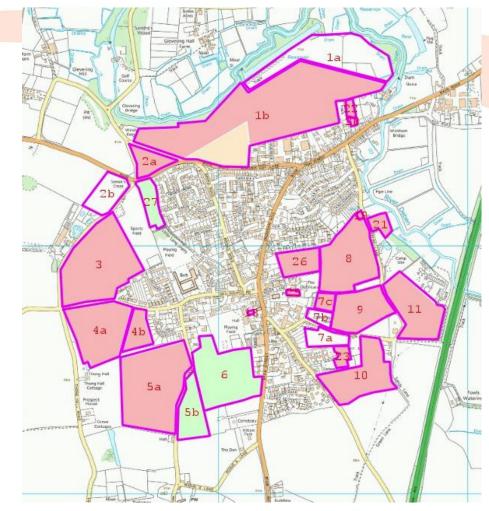
Sites were classed as:

Red – not appropriate for development

Amber – potentially suitable for development if issues can be resolved or mitigated

Green – suitable for development.

Sites not coloured inappropriate for housing.





HABITATS REGULATIONS ASSESSMENT SCREENING REPORT AND STRATEGIC ENVIRONMENTAL ASSESSMENT SCOPING DOCUMENT

Navigus Planning has completed these documents and they have now been sent to the appropriate regulatory bodies to ensure that all required aspects have been addressed



PROPOSED OPTIONS

Housing

- Simons Cross
- Old School Farm
- Potential Business Development
- Proposed New Car Park
- Proposed Location for Pump Track
- Local Green Space Proposal
- Areas to be protected from Development
- Non Designated Heritage Assets
- Retail Boundary Change
- Conservation Area Boundary Change



HOUSING – SIMONS CROSS

- Site 27 (Allotments) about 22 houses
- Vehicle access from Simon's Cross estate
- Allotments moved as shown
- 2 years to move
- New allotments 1000 year lease at zero rent
- Footpath access through site to allotments.



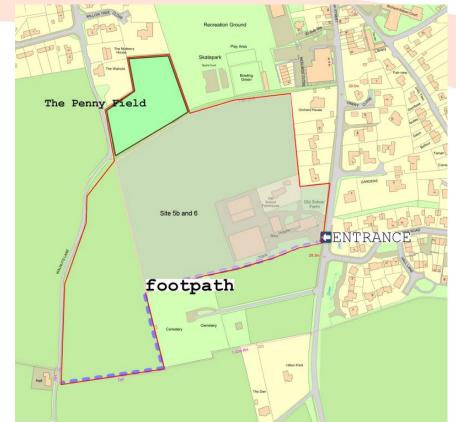
Date Created: 11-3-2018 | Map Centre (Easting/Northing): 629661 / 256167 | Scale: 1:1800 | © Crown copyright and database right. All rights reserved (00009999) 2018

• Refurbished Play area



HOUSING - OLD SCHOOL FARM

- Site Submitted for development bounded by red line
- Development only allowed on part of site (grey shade)
- The Penny Field to become recreational Green Space
- Area to west of site not allowed for development to protect key views
- Old School building to be retained
- Area 4.55Ha (grey shade)
- About 80 dwellings
- Screening on West side
- Adequate parking provision
- Higher proportion of 2 bedroomed dwellings
- Potential for Retirement Homes





POTENTIAL BUSINESS DEVELOPMENT

- North of Border Cot Lane
- In Special Landscape Area (SSP27)
- 0.79 Ha
- Low rise
- Adequate parking provision



- Access from B1078 near Telephone Exchange
- Screening on Northern Edge and Road Boundary



PROPOSED NEW CAR PARK

- 80 spaces for cars, m/c, bicycles and some vans
- In Special Landscape Area
- Access opposite Lehman House entrance
- Disabled pedestrian access to village
- New Car Park
 Wickham Market CP

 Wickham Market CP
 Wickham Market CP
- Track on southern boundary to allow access to the field
- Double yellow lines on Chapel Lane to improve access



PROPOSED PUMP TRACK LOCATION

- South of Mill Lane
- Currently under Higher Level Stewardship Agreement
- In Special Landscape Area
- Close to proposed new car park
- What is a PUMP TRACK? – See next slide



PUMP TRACK IMAGES













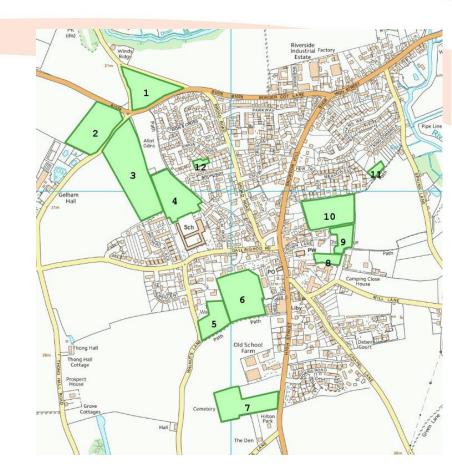






LOCAL GREEN SPACE

- 1. The Triangular Field
- 2. Proposed New Allotments
- 3. The Simon's Cross Playing Fields
- 4. The School Playing Fields
- 5. The Penny Field
- 6. The Village Hall Playing Field
- 7. The Cemetery
- 8. The Church Pightle
- 9. The Beehive Playing Area
- 10. The Glebe Allotments
- 11. Land off King Edwards Avenue
- 12. Simon's Cross Estate





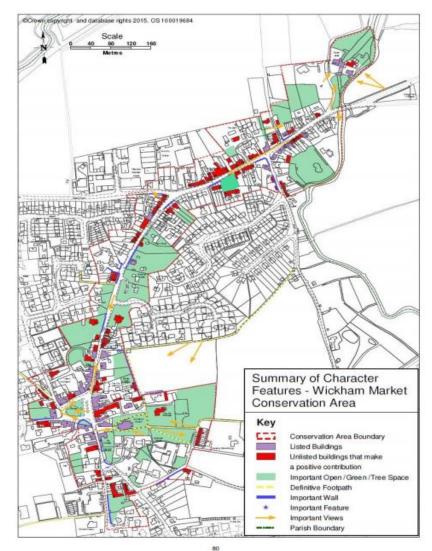
AREAS TO BE PROTECTED FROM DEVELOPMENT

Policy SSP39 – Areas to be Protected from Development

Areas to be protected from development comprise local scale sites, gaps, gardens and spaces that make an important contribution to the character and setting of a settlement in their undeveloped form. Accordingly, development within these areas will be severely restricted.

Neighbourhood Plan Proposal

Designate the Important Open/ Green / Tree Space as listed in the extant Conservation Area Appraisal document as "Areas to be Protected from Development"



NPPF States:

What are non-designated heritage assets and how important are they?

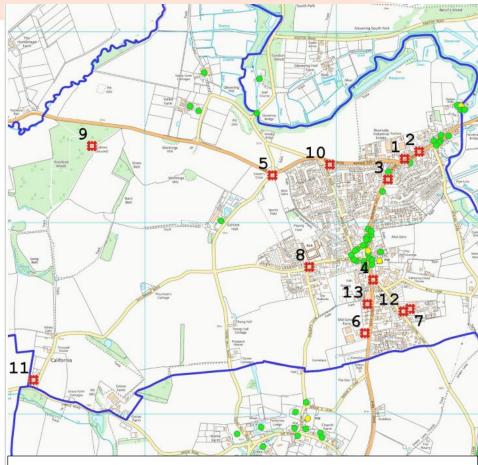
Local planning authorities may identify non-designated heritage assets. These are buildings, monuments, sites, places, areas or landscapes identified as having a degree of significance meriting consideration in planning decisions but which are not formally <u>designated heritage</u> <u>assets</u>. In some areas, local authorities identify some nondesignated heritage assets as 'locally listed'.

The following assets are currently proposed:

- 1 Milepost 8 Flint Cottages
- 2- Entrance to Whitmore and Binyon Ironworks
- 3 The Village Pump 9 The Gallows
- 4 The War Memorial 10 Flint Cottages
- 5 Pill Box 11 Rendered Cottages
- 6 The Old School 12 Waterloo House
- 7 The Old Workhouse, Deben Court 13 Orchard House

What have we missed?

SOME PICTURES WILL FOLLOW



Listed Buildings are marked with a green dot

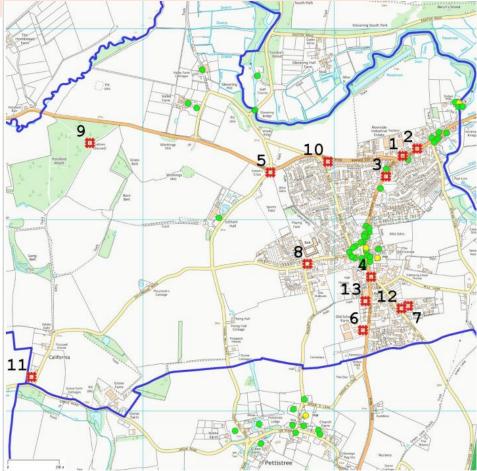


NPPF States:

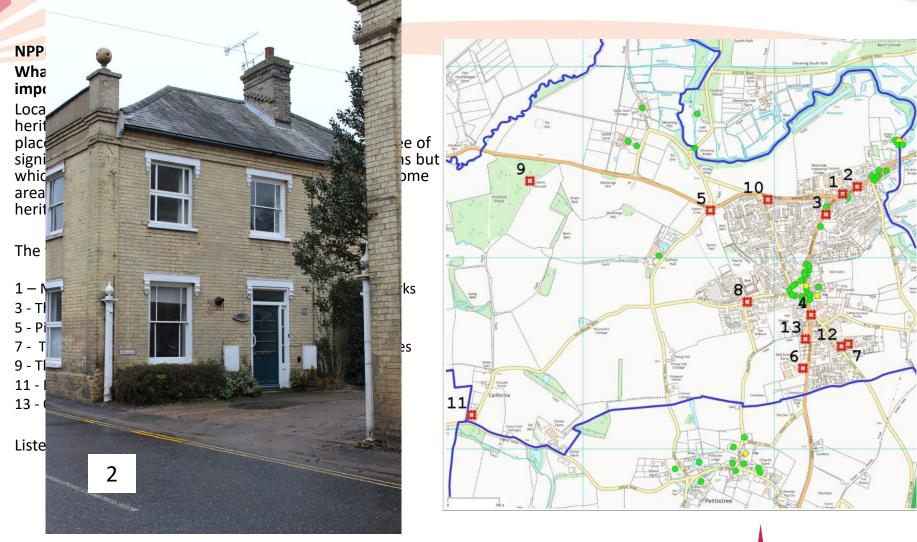
What are non-designated heritage assets and how important are they?

Local planning authorities may identify non-designated heritage assets. These are buildings, monuments, sites, places, areas or landscapes identified as having a degree of significance meriting consideration in planning decisions but which are not formally <u>designated heritage assets</u>. In some areas, local authorities identify some non-designated















NPPF States:

6

What are non-designated heritage assets and how important are they?

Local planning authorities may identify non-designated heritage assets. These are buildings, monuments, sites, places areas or landscapes identified as having a degree of



10



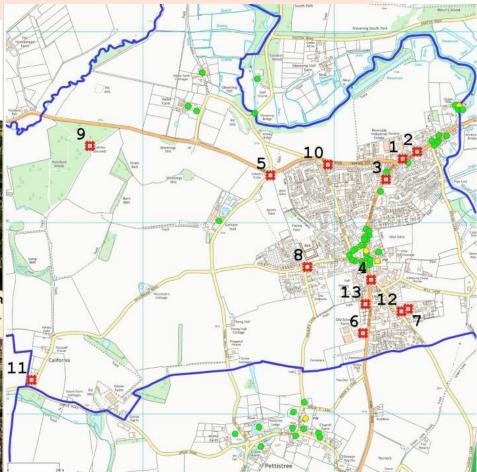


NPPF States:

What are non-designated heritage assets and how important are they?

Local planning authorities may identify non-designated heritage assets. These are buildings, monuments, sites, places, areas or landscapes identified as having a degree of

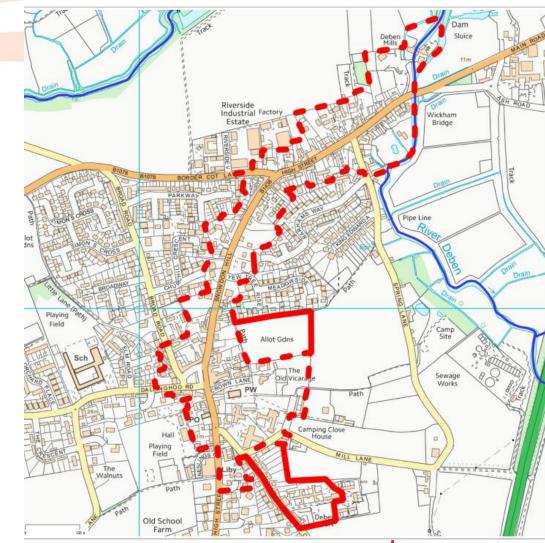






CONSERVATION AREA BOUNDARY

- The current Conservation Area Boundary is shown in the dashed red line.
- The proposal is for two extensions to the designated area.
- 1 Deben Court (The Old Workhouse).
- 2 The Glebe Allotments.



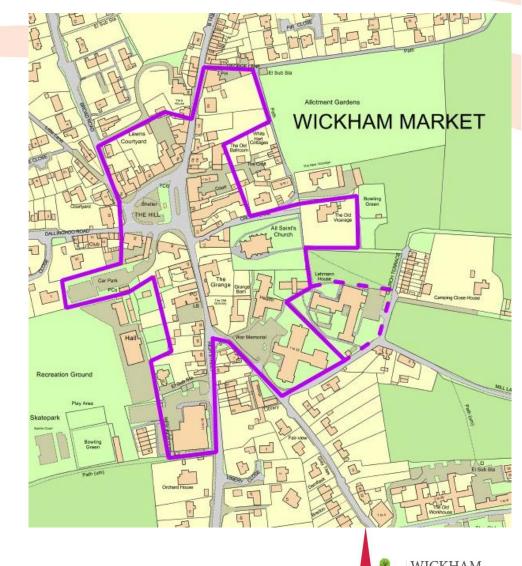


RETAIL CENTRE BOUNDARY

The Village Retail Centre Boundary in the current SCDC Local Plan is shown by the solid purple line and part of the guidance states that it should include:

D1 – Non Residential Institutions – e.g. clinics, health centres, creches, day nurseries, schools, church halls, libraries.

The proposal is to expand the boundary as shown by the dashed line to include Lehman House Care Home.



NEXT STEPS

- Complete Strategic Environmental Assessment
- Complete Habitats Regulations Assessment
- Viability of Proposals Report
- Draft Neighbourhood Plan
- Pre-submission consultation
- Submit to SCDC to forward for examination
- SCDC to initiate any necessary changes
- Referendum
- Pass to SCDC for implementation

